Middle River Complex Photo Tour -Sediment

November, 2013


L

Tom Blackman Project Lead


Gary Cambre Communications Manager

Sediment Remedy Schedule


Work is being performed now to prepare for Sediment Remediation.




The project team, regulators, and researchers work together to optimize sediment cleanup plans.




In September 2013, sediment sampling was performed near outfalls and in **Dark Head Cove and Cow Pen Creek to** further understanding of areas where sediment remediation is being planned.



Sediment investigations are performed from a small barge. 6




Preparing to take a sediment core.



Dye Test Location #5 at outfall

In October 2013, a bulkhead dye test investigation was performed along Dark Head Cove to evaluate whether storm water drains properly (as shown here) from outfalls or other areas where storm water enters the cove.



The tracer substance to be used is a red dye called rhodamine, which is not harmful to people or the ecosystem. Rhodamine is approved by the National Sanitation Foundation for use because it is inert and readily breaks down in the receiving waters.

Dye Test area #7 close up view shows area of leakage. Work continues in preparation for Sediment remediation. Future updates will be provided.

A Citizens Guide and Feasibility Study Fact Sheet on Sediment are also available on this webpage (www.lockheedmartin/middle river).